

Camden Council Attachments

Ordinary Council Meeting 24 July 2018

> Camden Council Administration Centre 70 Central Avenue Oran Park



ORDINARY COUNCIL

ATTACHMENTS - ORDINARY COUNCIL

ORD01	Minor Amendm	nents to Camden Rural Lands Strategy					
	Attachment 1:	ment 1: draft amendments to Camden Rural Lands Strategy (Proposed changes in red)					
ORD02	Addition of Mir	nimum Lot Controls in Camden LEP 2010					
	Attachment 1:	Submission to DPE	22				
	Attachment 2:	Attachment - concerns	28				
	Attachment 3:	Proposed Amendment - Minimum Lot and frontage controls	30				
ORD03	Investment Mo	nies - June 2018					
	Attachment 1:	Investment Report - June 2018	55				



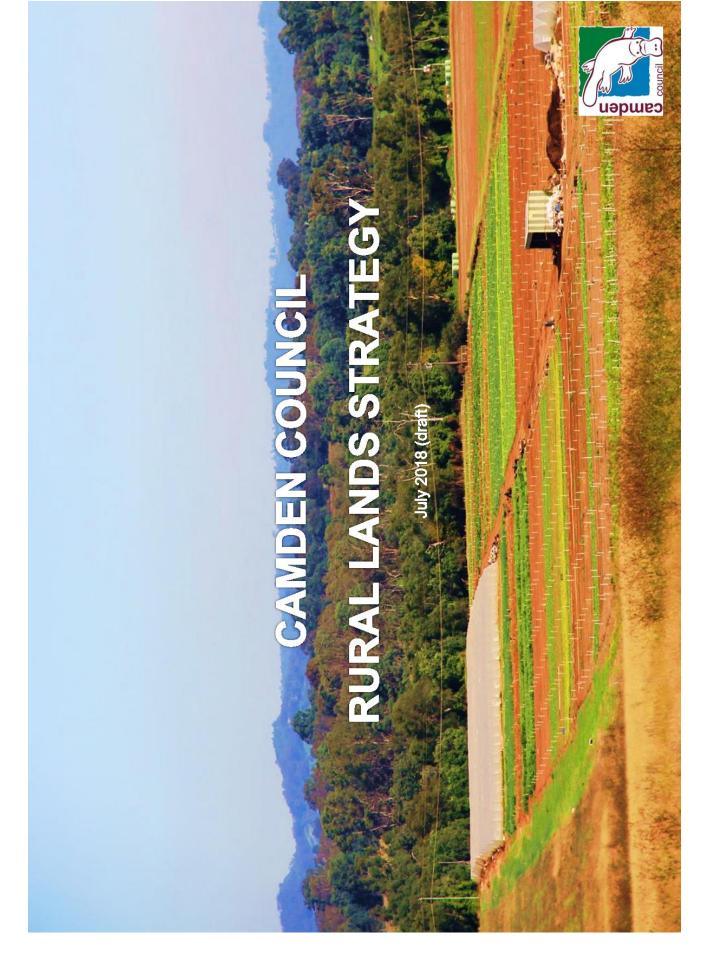


Table of Contents Executive Summary
Background
Strategic Context
Greater Sydney Region Plan & Western City District Plan5
NSW Government Right to Farm Policy
Community Strategic Plan
Camden Economic Development Strategy 2013
Policy Preparation & Review Process
Development and planning considerations
Infrastructure and Growth
Land Use & Conflict
Camden's Rural Economy
Scenic and Cultural Landscape
Constraints
Sydney Metropolitan Rural Area
Key Planning Principles
Strategy Actions
Criteria for Rezoning Proposals
Conclusion

Executive Summary

with current agricultural land use accounting for 50% of the LGA. The eventual development of land within the The Camden Local Government Area (LGA) has historically been known as a highly productive rural region South West Priority Growth Area (SWGA) will reduce the total area of rural land to one third of the Camden LGA.

Council's Community Strategic Plan outlines the challenges and opportunities expressed by the community including maximising the opportunities from growth and retaining the valued aspects of Camden's rural and country heritage and landscape. The Plan identifies the need for Camden's growth to be managed carefully and effectively to ensure the retention of the places, landscapes and characteristics of Camden's rural and country heritage and backdrop.

M9 Orbital. In response to these pressures, Council engaged the expertise of Booth Associates to prepare a As Camden develops there are a number of emerging pressures that have the potential to have significant impact on Camden's rural lands including the Western Sydney Airport, South West Rail Link extension and the Rural Lands Study (2016) which provides the evidence base for this Strategy


This Strategy includes key planning principles and a corresponding set of actions.

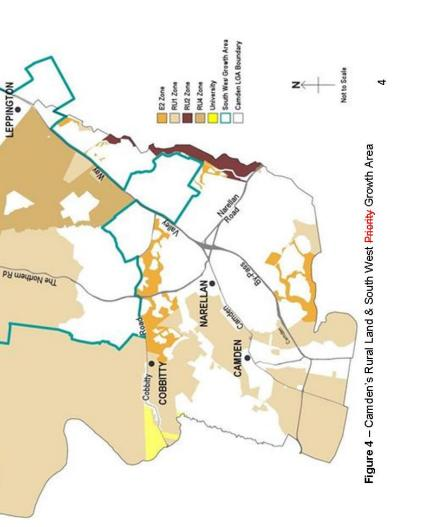
The key planning principles are:

- Protect Camden's remaining rural lands;
- Retain Camden's valued scenic and cultural landscapes; N
 - Provide certainty and avoid rural land fragmentation; ć
 - Minimise and manage rural land use conflict; 4
 - Enhance Camden's Rural Economy;
 -
- Maximise opportunities for relocation of rural enterprises. Minimise unplanned non-agricultural development; and

This Strategy will help guide decision making on land use planning on and adjacent to rural zoned land.

exception of the action to investigate the potential introduction of appropriate zones within the SWGA The Rural Lands Strategy does not apply to land within the South West Priority Growth Area (with the to provide a buffer between rural land uses and urban development) m





Metropolitan Area and is within the Macarthur region. The area's rich farming heritage can be traced back to 1795 when Governor Hunter went in search of stray cattle and found them settled by the allowing him to import the first pure merino rams and ewes to Australia. Grape growing was introduced in the early 1800s The Camden LGA is located on the fringes of the Sydney exists today. Much of Camden's proud farming history stems from the influence of the Macarthur family. This began in 1803 when Lord Camden granted John Macarthur more than 5,000 acres through experienced European winemakers with the Macarthurs at wines were soon winning gold medals in England, resulting in Nepean River, a place he named 'Cowpastures' – a name that still Camden Park establishing the first commercial vineyard. Local Camden vines being used to establish vineyards in the United Kingdom.

EPPINGT

BRINGELLY

The Camden LGA is currently experiencing significant expansion of highly productive rural region with current agricultural land use Area will reduce the total area of rural land to one-third of the urban development. The LGA has historically been known as a accounting for 50% of the LGA. The South West Priority Growth Camden LGA.

Background

ORD01

Attachment 1

ORD01

Strategic Context

Greater Sydney Region Plan & Western City District Plan

scenic and cultural landscapes (Strategy 28.1) and to limit urban development to within the The Greater Sydney Region Plan highlights the need for scenic and cultural landscapes to be protected and for environmental, social and economic values in rural areas to be protected and enhanced. Importantly, the Plan includes strategies to identify and protect urban area (Strategy 29.2). The Western City District Plan highlights the environmental, social and economic values of the Metropolitan Rural Area and the Plan includes priorities to protect and enhance scenic and cultural landscapes (W16) and to better manage rural areas (W17)

for neighbouring urban communities. The Plan also notes that Western Sydney Airport will be a The District Plan notes that the rural hills and ridgelines of Camden create a distinct setting catalyst for agricultural export from the region.

NSW Government Right to Farm Policy

The NSW Government has adopted a Right to Farm Policy. The main intent of the policy interference arising from complaints from neighbours and other land users. The Right to relates to a desire by farmers to undertake lawful agricultural practices without conflict or Farm Policy contains a number of actions which aim to:

- Strengthen land use planning;
- Improve education and awareness;
- Ensure current reviews of environmental planning instruments (such as State Local Environmental Plan) include consideration of options to ensure best land use Instrument Standard the and outcomes and to minimise conflicts; and Policies Planning Environmental
- Establish a baseline and ongoing monitoring and evaluation for complaints related to farming.

This Strategy broadly aligns to the Government's Right to Farm Policy.





draft amendments to Camden Rural Lands Strategy (Proposed changes in red)

This Strategy aligns with the Community Strategic Plan which includes the following objectives:

- Urban development is managed effectively; and
 - Rural land is adequately administered.

The actions identified in this Strategy will provide a framework to achieve these objectives.

Camden Economic Development Strategy 2013

The Economic Development Strategy provides a plan of action to guide SWOT Analysis identified the strength of this Sector, on the need to develop and build on existing agriculture knowledge, markets and explore opportunities with agricultural research and innovation. Another major opportunity identified food production in order to offset the impact of the loss of agricultural land economic development activities. A number of 'Target Sectors' are identified by the Strategy in this Sector is to provide and support opportunities for fresh which guide the areas on which Council will focus over a four year period. the With particular reference to the Agricultural Target Sector, through the development of the South West Priority Growth Area



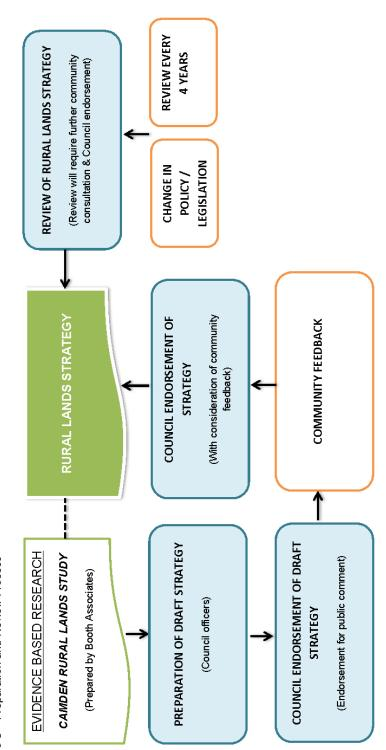
ORD01



Policy Preparation & Review Process

Figure 8 – Preparation and Review Process





Infrastructure and Growth

There are a number of emerging pressures that have the potential to have significant impact on Camden's rural lands including the Western Sydney Airport and the Outer Sydney Orbital (OSO)

Q possible future motorway and freight rail line. Council objected to the at-grade alignment of the OSO on various grounds, including the likely adverse impact The OSO needs particular consideration. Transport for NSW has recently consulted with the community on a recommended corridor of land for the OSO for on Camden's agricultural lands and agricultural economy

Council's submission is available to view at https://www.camden.nsw.gov.au/council/plans-and-strategies/submissions-and-position-papers/

Following the consultation of the proposed OSO alignment, Transport for NSW have released new information about the OSO including the provision of a future 10 kilometre tunnel from north of Cobbitty Road, Cobbitty to south-east of Cawdor Road, Cawdor

Land Use & Conflict

The Camden LGA is a productive agricultural area, and a large proportion of this activity is associated with intensive agriculture land uses. These intensive land uses occupy a relatively small proportion of land in the LGA, and consist mainly of poultry, pigs, vegetables, nurseries, cut flowers and cultivated turf. The Camden LGA has a long tradition of agricultural pursuits and this has assisted to control land use conflict as residents who work in agriculture are generally more understanding of the impacts associated with this industry. As more urban development occurs and residential populations grow where employment in agriculture is not as high, land use conflict increases.

Left unresolved, land use conflict has the potential to result in the displacement of rural industries. While Council has a role in facilitating orderly planning and development, good industry management is key for achieving positive outcomes.

draft amendments to Camden Rural Lands Strategy (Proposed changes in red)

Attachments for the Ordinary Council Meeting held on 24 July 2018 - Page 11

∞

ORD01

Camden's Rural Economy

with fresh food, but because of other benefits which arise through protection of Camden's rural land is important, not only because of its role in providing Sydney the land such as tourism and cultural and landscape values.

for hay. Further, tourism in the Camden Council area is important financially to cultivated turf, sheep and lambs, dairy cattle, beef cattle and crops and pastures Agricultural production in the Camden Local Government Area is significant. Camden is a significant producer of grapes for wine, cauliflowers, lettuce, the rural sector, with strong growth potential.

Scenic and Cultural Landscape

The main components of Camden's landscape are hills and ridges, flood plains and remnant native vegetation. These are prominent in the visual gateways and routes in the area and deserve special consideration and protection

historic properties of state significance due to their rarity, integrity and ability to The rural heartland of Camden is composed of landscapes which clearly demonstrate historic settlement patterns and associations. There are many demonstrate historic associations and processes.

Figure 9- Vineyard, Camden


There are important views into and out of Camden Town and Cobbitty Village. There is also need to maintain scenic quality, a range of scenic character types, visual access to the landscape and to landmark features, the historic meaning of landscape and the ability to interpret, conserve and manage visual and cultural heritage impacts.

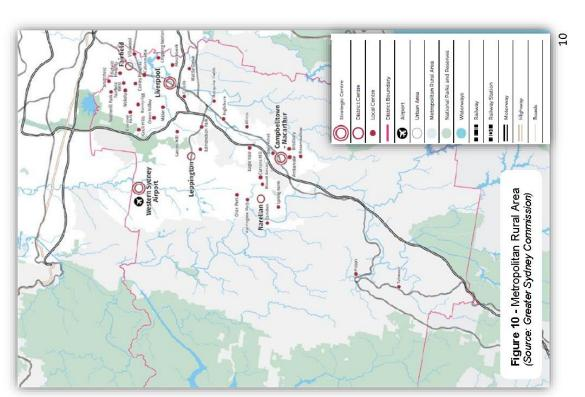
The Camden Rural Lands Study (Booth Associates, 2016) found that protection of the scenic amenity and rural character of the LGA is warranted

Constraints

potential. These include flooding, native vegetation and bushfire risk. Notably, the Nepean River which runs north along the western side of the Camden LGA and development There are a number of key land development constraints that must be recognised when considering current land use, land capability, includes a significant floodplain. Flood plains act as a natural buffer for urban encroachment and should be protected.

Floodplain soils such as those on the Nepean River can be very productive as they tend to be highly fertile. These areas also have access to water which can be used for irrigation. The risk and impact of flooding however, is significant and can be a disincentive to development including intensive horticulture and intensive animal production. თ





Sydney Metropolitan Rural Area

A Plan for Growing Sydney adopted the term 'Metropolitan Rural Area' (MRA) to describe the non-urban areas at the periphery of Greater Sydney.

The Western City District Plan provides a more detailed vision for the MRA and explains that the MRA includes primary production and resource extraction, tourism and recreational assets, towns and villages.

Urban development in the Metropolitan Rural Area will only be considered in the urban investigation areas identified in the Greater Sydney Region Plan. This approach complements Action 30 of the District Plan to protect and support agricultural production and mineral resources by preventing inappropriately dispersed urban activities in rural areas.

The District Plan promotes a design-led, place-based planning approach in the MRA to help manage environmental, social and economic values, maximise the productive use of rural areas, and to incentivise biodiversity protection for remnant bushland vegetation. The District Plan notes that increased demand for biodiversity offset sites and limiting urban development in the Metropolitan Rural Area will help make it more attractive for landowners to protect biodiversity on private land.

The key District Plan actions associated with the Metropolitan Rural Area include:

- Action 78 Maintain or enhance the values of the MRA using placebased planning to deliver targeted environmental, social and economic outcomes
- Action 79 Limit urban development to within the Urban Area, except for the investigation areas at Horsley Park, Orchard Hills, and east of The Northern Road, Luddenham.

draft amendments to Camden Rural Lands Strategy (Proposed changes in red)

Key Planning Principles Table 1 (below) outlines the seven key planning principles that will inform land use planning decision making for Camden.

Table 1 – Key Principles – Rural Planning

Principle	Background
P1. Protect Camden's remaining rural lands	Camden's rural land is important, not only because of its role in providing Sydney with fresh food, but because of other benefits which arise through protection of rural land. These benefits include tourism and scenic and cultural landscape values which provide a positive contribution to Camden's identity and social fabric.
	Agriculture is a significant industry for the Camden LGA with the value of production in 2010 being \$43.5M. Beyond its economic contribution, Camden's rural lands provide much valued scenic amenity and rural character for which Camden is known for.
	There are a number of emerging pressures that have the potential to have a significant impact on Camden's rural lands including the M9 Orbital, Western Sydney Airport, and the review of the South West Priority Growth Area (SWGA).
	There is a need to address rural character and land use conflict at the interface of the SWPGA and surrounding rural zoned land.
P2. Retain Camden's valued scenic and cultural landscapes	The main components of Camden's landscape are hills and ridges, flood plains and remnant native vegetation. These are prominent in the visual gateways and routes in the area and deserve special consideration and protection.
	The rural heartland of Camden is composed of landscapes which clearly demonstrate historic settlement patterns and associations. There are many historic homesteads which have views to one another and there are important visual views into and out of Camden Town and Cobbitty Village.
	This principle is in line with the Greater Sydney Region Plan which includes strategies to identify and protect scenic and cultural landscapes (Strategy 28.1) and to limit urban development to within the urban area (Strategy 29.2).
P3. Provide certainty and avoid rural land fragmentation	Agricultural productivity relies upon land use planning controls such as zoning and minimum lot sizes to protect land from speculation, inappropriate development and increased land prices.

Principle	Background
	The existing minimum lot sizes are an effective tool to avoid further land fragmentation and minimise and manage land use conflict.
P4. Minimise and manage rural land use conflict	Land use conflicts between rural producers and residents surrounding them can be an impediment to agricultural production.
	The Camden LGA is a productive agricultural area, and a large proportion of this activity is associated with intensive agriculture land uses. These intensive land uses occupy a relatively small proportion of land in the LGA, and consists mainly of poultry, pigs, vegetables, nurseries, cut flowers and cultivated turf.
	Rural-urban conflicts typically arise where there is insufficient separation between incompatible land uses, where rural activity is poorly managed or where new residents do not understand the type of activities prevalent in their new location.
P5. Enhance Camden's Rural Economy	There is a need to enhance Camden's rural economy by identifying potential activities through which Camden Council can support and promote viable and sustainable agriculture.
	There are a number of agricultural opportunities that may result from the development of the Western Sydney airport. This includes closer proximity to domestic and international markets using air freight that could support and grow certain agricultural sectors such as fresh cut flowers.
	The University of Sydney (Camden Campus) is Australia's leading tertiary education provider in Agriculture and Veterinary Science. The Camden Campus is an important asset that should be protected from urban encroachment. Council will work with the University to investigate innovative opportunities for the Camden Campus.
P6. Minimise unplanned non- agricultural development	This principle is in line with the Greater Sydney Region Plan which includes strategies to identify and protect scenic and cultural landscapes (Strategy 28.1) and to limit urban development to within the urban area (Strategy 29.2).
P7. Maximise opportunities for relocation of rural enterprises.	There is a need to maximise the opportunities for the relocation of rural enterprises displaced by the SWPGA. All existing RU4 small lot primary production land is located within the SWPGA. As a result of the progressive conversion of this land for urban purposes there will no longer be any RU4 land in Camden LGA. In addition, RU1 primary production zoned land will be reduced significantly.

ORD01

Strategy Actions Table 2 – Strategy Actions

ns/strategies	ving Sydney istrict Plan	Camden Community Strategic Plan	Environmental	Camden Development Control Plan 2011	Sydney Region Growth Centres State Environmental Planning Policy.	Camden Community Strategic Plan	ımic trategy 2013
Relevant other plans/strategies	 A Plan for Growing Sydney Western City District Plan 	- Camden Comr Plan	- Camden Local Environmental Plan 2010	- Camden Devel Plan 2011	 Sydney Region Growth Centre State Environmental Planning Policy. 	- Camden Comm Plan	- Camden Economic Development Strategy 2013
Timeframe	On adoption of Strategy.	Ongoing	Ongoing			Ongoing	
Measurement	Adopted Strategy is forwarded to Transport for NSW.	Council has ongoing dialogue with Transport for NSW and the Greater Sydney Commission and adjoining Councils regarding the protection of Camden's Rural Lands.	Undertaken during precinct planning.			Council has ongoing dialogue	war vyoionality Council to explore options to protect agricultural land and encourage food
Action	Provide an advocacy role that the preferred M9 corridor option minimises impact on rural zoned land.		Investigate the potential introduction of appropriate zones within the South West	Priority Growth Area to provide a burrer between rural land uses and urban development.		Work with Wollondilly Council to explore options to protect agricultural land and	encourage rood production.
Principle	1. Protect • Camden's	remaining rural lands	•			•	

Relevant other plans/strategies		- Camden Local Environmental Plan 2010	- Camden Community Strategic Plan	- Camden Local Environmental		- Camden Development Control Plan 2010		- Camden Local Environmental Plan 2010	- Camden Development Control Plan 2010	- Camden Local Environmental Plan 2010	- Camden Development Control Plan 2011	- Camden Community Strategic Plan
Timeframe		2018-19		2018-19*	*Following completion of Visual Study	2018-19*	*Following completion of Visual Study.	Ongoing	2017-18	Ongoing		2017-18
Measurement	production.	Visual Study is completed.		Camden Local Environmental Plan	2010 is reviewed.	Camden Development	Control Plan 2010 is reviewed.	40ha minimum lot size is retained.	Camden Development Control Plan 2010 is reviewed.	Undertaken during precinct planning.		Informative / education material
Action		Undertake a detailed visual study of Camden's rural lands (excluding the South West Priority Growth Area) in	conjunction with key stakeholders.	Investigate options to incorporate scenic	protection contracts Plan 2010.	Review existing development controls to provide additional quidance on scenic	protection.	Retain the existing 40ha minimum lot size (Camden LEP 2010) for rural land to avoid further land ownership fragmentation.	Review existing development controls to provide additional guidance on land use conflict.	Investigate the potential introduction of appropriate zones within the South West Priority Growth Area to provide a huffer	between rural land uses and transition urban development.	Prepare informative / educational material for the community about
Principle		2. Retain • Camden's valued scenic	and cultural landscapes	•		•		3. Provide • certainty and avoid rural land fragmentation	 Minimise and manage rural land use conflict 	•		•

ORD01

Principle	Action	Measurement	Timeframe	Relevant other plans/strategies
	farming impacts and conflicts.	is available to the community and is available to download on Camden Council's website.		
5. Enhance Camden's Rural Economy	 Investigate potential activities to support and promote viable and sustainable agriculture. 	Ongoing implementation of the Economic Development Strategy	Ongoing	 Western City District Plan Camden Economic Development Strategy 2013
,	 Work with the University of Sydney to investigate innovative opportunities for the Camden Campus. 	Ongoing implementation of the Economic Development Strategy.	Ongoing	 Western City District Plan Camden Economic Development Strategy 2013
6. Minimise unplanned non- agricultural development on rural land	 Monitor the implementation of the criteria for planning proposals seeking rezonings on rural land (excluding SWPGA). 	Criteria for planning proposals is reviewed and monitored annually.	Ongoing	- Camden Local Environmental Plan 2010
7. Maximise opportunities for relocation of rural enterprises.	Retain the 40ha minimum lot size for rural land.	40ha minimum lot size is retained.	Ongoing	- Camden Local Environmental Plan 2010

The table below outlines a set of guiding criteria to assist in the assessment of planning proposals for rezonings on rural land (outside of the SWGA). The assessment criteria is intended as a guide only and proponents will be subject to the assessment processes that apply to all planning proposals under NSW planning legislation and guidelines.

Taƙ	Table 3 – Criteria for Rezoning Proposals	
₽	Assessment Criteria	Key considerations (Pre-Gateway)
-	Proposals must be consistent with state and local strategic plans.	 Improvement / ongoing maintenance of biodiversity, ecological, scenic and productive values.
		 Agricultural land production value.
		Rural economic benefit:
		 Net community benefit.
2	Proposals must not adversely impact on the operation of existing rural	 Existing intensive agricultural land uses.
		 Land use conflict – utilisation of the Land Use Conflict Risk Assessment (LUCRA) tool developed by the NSW Department of Primary Industries.
1		
ო	Proposals must be a logical extension to existing urban areas.	 Proximity to public transport and other community services.
		 Essential services availability (including cost of extending services or upgrading roads and other infrastructure).
4	Proposals must not reduce the quality of scenic landscapes, vistas, ridgelines, or heritage values.	 Siting and design impacts.
		 Natural and physical constraints and opportunity of rural land, including high value vegetation, bushfire and flooding.

ORD01


17



Conclusion

there are a number of emerging pressures that have the potential to have a significant impact on Camden's rural lands namely the Western Sydney Airport and the M9 Orbital. In response to these pressures, this Strategy highlights the need to protect Camden's valuable rural lands which are an important local and district feature. The Camden LGA is one of the fastest growing areas in Australia and

Camden's rural land is important, not only because of its role in providing protection of the land such as tourism and cultural and landscape values which provide a positive contribution to Camden's identity and social Sydney with fresh food, but because of other benefits which arise through fabric. This Strategy is in line with the Western City District Plan which includes priorities to protect and enhance scenic and cultural landscapes (W16) and to better manage rural areas (W17).





Submission to Department Planning & Environment

Draft Medium Density Housing Code and Draft Medium Density Design Guide

13 December 2016



SUBMISSION – OPTIONS FOR LOW RISE MEDIUM DENSITY HOUSING AS COMPLYING DEVELOPMENT

Introduction

Camden Council welcomes the opportunity to comment on the Draft Medium Density Housing Code (MDHC) and the Explanation of Intended Effects – Proposed Medium Density Design Guide (MDDG).

Camden Council objects to the inclusion of medium density housing as complying development and to permit subdivision of allotments below that of the minimum allotment size control.

The legislative changes to the Housing Code and controls in the MDDG appear to be designed for infill developments in inner Sydney rather than Councils, such as Camden, where greenfield development is the norm. The changes affect Council's ability to control and predict population density, undermining the master planning process and affecting the efficient delivery of planned infrastructure.

This objection is in addition to Council's submission, dated 26 February 2016 to DPE's discussion paper "*Options for Low Rise Medium Density Housing as Complying Development*". Council is concerned that the draft documents have not sufficiently addressed a number of key concerns raised in the last objection. Particularly, the challenges associated with introducing unplanned development in locations where precise infrastructure and community planning is required.

A copy of Council's objection to the discussion paper is contained in Attachment 1.

Key concerns relating to the draft documentation

Council has identified the following key concerns and issues, with the draft documentation:

1. Strategic Intent of the proposed amendment

The Draft South-West District Plan has identified a need for an additional 143,000 dwellings in the next 20 years, with Camden proposed to provide a large percentage of this housing target.

From 2012-2016, approximately 8,220 residential lots were approved by Camden Council, this equates to an average of 2,055 lots per year.

In addition, Camden Council's average determination time (November 2015 – 2016) for a development application is approximately 34.5 days, meeting legislated requirements.

While Council recongises the need for greater housing diversity and streamlined approvals, the above statistics show that Camden is already achieving these targets by providing a large proportion of housing within targeted timeframes.

Camden Council is unique in that the large majority of the LGA is within the South West Priority Growth Area. The challenges faced within a greenfield area are not the same



SUBMISSION – OPTIONS FOR LOW RISE MEDIUM DENSITY HOUSING AS COMPLYING DEVELOPMENT

as an infill area in inner Sydney and therefore, the changes are not considered the most appropriate way to facilitate increased development in the LGA.

A better approach would be to ensure that each area of Camden has targets for the provision of a range of housing types and densities in appropriate locations. This would then provide Councils with greater control over densities and urban design outcomes, whilst still achieving target for the provision of affordable housing.

Recommendation

That the Camden LGA should be excluded from the draft changes to the Codes SEPP.

2. Impacts on housing density and associated planned infrastructure.

The proposed subdivision amendments, to allow torrens title subdivision below Council's minimum allotment size, could result in unpredictable density increases across the Camden LGA.

In established suburbs, these changes will enable the approval of torrens title subdivision below the minimum allotment size. The proposed changes will increase the viability of this form of housing and result in an increase of medium density housing and dual occupancies, and a corresponding increase in residential density.

The changes will affect Council's planning infrastructure provision and affect neighbourhood character.

In greenfield areas, increase without consultation will affect the preparation of VPAs and contribution plans. Unpredictable population increases make the provision of open space, community facilities, and road networks provision difficult. Incorrect contribution plans can also affect housing affordability, as increased contribution levies equate to higher build prices.

Recommendation

The proposed amendments to the Codes SEPP will create significant contribution planning and infrastructure provision issues within the LGA.

Greenfield areas are subject to extensive master planning to ensure infrastructure is sized and appropriately located to cater for the new community. Master planning also ensures an appropriate mix of densities and housing types in the right locations, with improved urban design outcomes. The proposed changes would negate the masterplanning process by providing additional densities outside those predicted by the masterplan.

3. Inadequate community consultation proposed under the Housing Code changes

Under clause 130AB of the *Environmental Planning and Assessment Regulation 2000* (the Reg), CDCs are only notified to properties within 20m of the site and Council. This process does not allow for making of or consideration of submissions from neighbours.



SUBMISSION – OPTIONS FOR LOW RISE MEDIUM DENSITY HOUSING AS COMPLYING DEVELOPMENT

Given medium density housing have inherently greater impacts on the local community, require a greater level of resources, and have the potential to significantly affect the streetscape character; the absence of proper community consultation is unacceptable and not in the public interest.

Recommendation

That the Reg be amended to include an exhibition period, similar to Development Applications, to allow the community and Council to make comment on medium density developments.

4. Impacts on Council resources

The proposed amendments will impact on Council resources.

Approvals under the current Codes SEPP are less complex and require limited information and/or involvement from Council officers. The proposed changes to include medium density housing will require increased referrals to council staff for information and advice on waste collection, drainage infrastructure and capacity and local traffic impact and advice.

Recommendation

Should the proposed amendments proceed, it is recommended that the regulations also be reviewed to allow Council to levy for advice on matters that affect Council assets and infrastructure.

5. Mandated carparking controls not reflective of Camden LGA

The MDDG controls require only 1 car space per dwelling, irrespective of the number of bedrooms.

Camden DCP 2011 requires a minimum of 1 car parking space per dwelling plus 0.2 spaces per 2 bedroom dwelling plus 0.5 spaces per 3 or more bedroom dwelling. Therefore, a 4 bedroom dwelling would require 2 spaces.

Given that 68% of households in Camden LGA have access to two or more motor vehicles compared to 44% in Greater Sydney, additional car parking, over and above the MDDG control, is required to accommodate for the needs of the local community.

Additionally, the 6m minimum lot frontage width required by the MDDG (for dual occupancies and terraces) restricts the ability to provide on-street parking, when a driveway is proposed at the dwelling frontage.

The insufficient car parking requirements in the Codes SEPP will place unreasonable pressure on on-street parking.



GIT CIT SUBMISSION – OPTIONS FOR LOW RISE MEDIUM DENSITY HOUSING AS COMPLYING DEVELOPMENT

Recommendation

Council's DCP parking and frontage requirements should apply to CDC developments.

6. Technical Concerns regarding controls

In addition to the wider strategic concerns discussed earlier in this report, there are a number of technical concerns regarding the implementation of the proposed changes which are summarised below and discussed in greater detail in the submission:

 <u>Issues associated with basement car parking has not been sufficiently</u> <u>considered</u>

The MDDG does not consider matters such as salinity, flooding and groundwater movements, which are of key concern.

<u>Acoustic Treatments</u>

The requirement for 2.1m high acoustic walls along classified roads is not supported. This will result in poor urban design outcomes and eliminate passive surveillance to the street.

Setbacks in laneways

The requirement for a zero setback from laneways is not supported. This would not provide sufficient setbacks for large vehicles to pass through laneways or for waste vehicles to empty waste without damaging private property.

• Concerns re accessible parking and adaptable housing

The guidelines do not consider the provision of adaptable housing. Should the proposed changes proceed it is recommended that a provision be included for the mandatory provision of adaptable housing for multi-dwelling developments.

7. Review of Certifier Qualifications

The proposed changes to the Codes SEPP will enable certifiers to approve medium density housing as complying development as outlined earlier in this report. The current system for CDC approvals does not require certifiers to undertake merit based assessment or consider urban design outcomes.

Recommendation

It is recommended that the DPE review the current requirements for certifiers in NSW and ensure suitable training for certifiers undertaking medium density approvals.



Concluding comments

For the reasons set above, Camden Council objects to the proposed Draft Medium Density Design Guide, the proposed changes to include medium density housing types as complying development under *State Environmental Planning Policy (Exempt and Complying Development Codes) 2008* and the addition of Clause 4.1C – Subdivision in the Standard Instrument.

Council Officers have reviewed the draft documents and raised concern, relating to the relevance of the documentation to achieve housing targets in the LGA, infrastructure provision, urban design outcomes, community consultation and Council resourcing.

While Council recognises the need for housing diversity in the Sydney metropolitan area, other methods such as the implementation of strategic housing policies and encouraging housing diversity during the rezoning process are preferred to achieve this outcome. These approaches are consistent with the initiatives of the Draft South-Western District Plan.

In considering the above, it is requested that the DPE does not proceed with the proposed changes to the Codes SEPP. However, if the proposed changes were to proceed, it is recommended that they do not apply to the Camden LGA.

Attachment: Key Concerns as a Result of the Housing Code

Density

Camden Council is one of the fastest growing councils in Greater Sydney. In 2016 - 2017, ABS estimated that the population of Camden grew by 8.4%, and was double the growth of City of Sydney at 4% and Parramatta at 3.6% (ABS, 2018).

A large percentage of this growth is through the construction of single dwellings, however dual occupancies, secondary dwellings and multi dwelling housing have also become increasingly popular in recent years.

Figure 1 shows the volume of dual occupancies, secondary dwellings and multi dwelling housing approved by Council and the number of CDC approvals for secondary dwellings from 2013 – 2017.

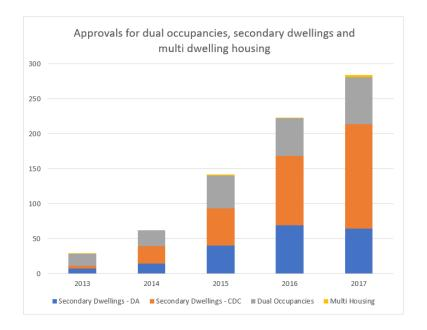


Figure 1: Approvals of dual occupancies, secondary dwellings and multi dwelling housing between 2013 - 2017

The Housing Code is likely to further increase the number of dual occupancies and multi dwelling housing by streamlining the approval process and allowing these types of developments on lots smaller than what is currently permitted in Council's controls.

Under the Housing Code, the minimum lot size of 400sqm will enable development of an additional 8,000 lots (approximately), that would previously not have met the minimum lot size requirements for dual occupancy development.

At a take up rate of 50%, an additional 4,000 dwellings could be constructed under Camden LEP 2010 (outside of the Growth Areas). These additional 4,000 dwellings equate to approximately 12,000 new residents across the LGA.

This unplanned growth will have density and character impacts, particularly on the character of established and newer release areas such as Elderslie and Spring Farm.

Infrastructure Provision

The Camden Contributions Plan 2011 (Camden CP) enables the collection of funds to provide infrastructure for the expected community. The Camden CP applies to land outside of the Growth Areas. The contribution rates and identified infrastructure, contained in the Camden CP are calculated according to Camden's forecast population (pre-Housing Code).

The existing Camden CP does not provide for sufficient local infrastructure to address the potential density increases resulting from the Housing Code.



CAMDEN COUNCIL PLANNING PROPOSAL

Amendment to Camden LEP 2010 to include minimum lot and minimum frontage controls to dual occupancies and multi dwelling housing

VERSION 1

July 2018

TABLE OF CONTENTS

Table of Contents	i
BACKGROUND	1
PART 1 – OBJECTIVES AND INTENDED OUTCOMES	5
PART 2 – EXPLAINATION OF PROVISIONS	6
PART 3 – JUSTIFICATION	7
Section A – Need for the Planning Proposal	7
Section B – Relationship to Strategic Planning Framework	10
Section C – Environmental, Social and Economic Impact	12
Section D - State and Commonwealth Interests	12
PART 4 – MAPPING	13
PART 5 – COMMUNITY CONSULTATION	13
PART 6 – PROJECT TIMEFRAME	14
Appendices	15
Appendix 1: Consistency against State Environmental Planning Policies	16
Appendix 2 : S117 Directions	20
Appendix 3: Council Meeting and Report Minutes	23

Camden Council

BACKGROUND

This planning proposal seeks to amend the Camden Local Environmental Plan 2010 (Camden LEP 2010). The proposal introduces a new clause (Clause 4.1D) to provide minimum lot size and minimum frontage controls for dual occupancies and manor houses.

The proposed minimum lot size controls aim to encourage low rise medium density housing which responds to the established character of localities outside of the Growth Areas and to ensure that sufficient space is provided for good quality architectural design, landscaping and ancillary developments such as car parking.

The proposed controls will also work in conjunction with the local housing strategies to be developed under the Western City District Plan. These controls help to ensure development is appropriately located where services and facilities are available.

Camden Council's Current Controls

Camden LEP 2010 was gazetted on 3 September 2010 and applies to all land in the Camden Local Government Area (LGA), with the exception of land which falls under State Environmental Planning Policy (Sydney Region Growth Centres) 2006 (Growth Centres SEPP).

Council is currently undertaking a comprehensive review of the LEP as part of its obligations to ensure controls remain reflective of local development trends. This review is expected to be completed towards the end of 2018.

Camden LEP 2010 does not contain minimum lot or minimum frontage controls for specific development types. Site controls are contained in Camden Development Control Plan 2011 (Camden DCP 2011). The current site requirements for low rise medium density development are as follows:

Development Type	Minimum Lot Size – Camden DCP 2011		
Dual Occupancies	600sqm or 800sqm on corner lots		
Multi Dwelling Housing	Min. lot frontage of 25m		

Figure 1: Existing Controls in Camden DCP 2011

Low Rise Medium Density Housing Code

In October 2016, the Department of Planning and Environment (DPE) exhibited a Draft Medium Density Housing Code (draft Housing Code) for public comment. The draft Housing Code proposed that dual occupancies, manor houses and multi dwelling housing, known as low rise medium density housing, be approved under a Complying Development Approvals

Camden Council

pathway and without the need for Council approval. The aim of the draft Housing Code was to fast track development and increase housing supply in Greater Sydney.

On 13 December 2016, Council resolved to forward a submission to DPE. Council's submission raised the following concerns:

- The draft Housing Code would affect Camden's ability to sustainably manage development in appropriate locations. This is important given the challenges the Council is facing in protecting its rural lands, providing sufficient infrastructure and facilitating further development in the Growth Areas;
- The draft Housing Code does not recognise the existing number of dwellings currently provided by Camden Council. Camden is currently meeting its required housing targets and is actively engaged in providing housing diversity to meet the community via its work with the Department of Planning in the Growth Areas;
- 3. Council has an average determination time of 34.5 days and is already meeting its legislative requirements. The draft Housing Code does not recognised Camden's ability to provide sufficient, and diversified housing to meet the needs of the community;
- 4. The CDC process does not provide sufficient opportunities for community consultation. This is particularly important given the significant impacts that medium density development would have on low density established areas;
- 5. The draft Housing Code would put additional strain on Council's resources including increased referrals to Council staff for information and advice on matters such as waste collection, drainage infrastructure and capacity, and local traffic impact and advice;
- The proposed car parking controls, which require one space per dwelling, do not marry with Camden's car parking demand which sees residents with 2 or more vehicles. The proposed controls also do not provide sufficient space to provide kerbside parking for the community;
- 7. The additional complexities associated with assessing medium density housing developments would require further education for Certifiers; and
- 8. A number of technical issues, such as basement excavation, acoustic treatments and laneway setbacks contained in the Design Guide need to be clarified.

In light of the above, the submission requested that Camden Council be excluded from the requirements of the draft Housing Code.

The DPE released a revised Housing Code in May 2018. The Housing Code included the ability to construct dual occupancies, manor houses and medium density housing (terraces) under a CDC approval and mandate minimum lot sizes and frontages below that currently enforced in the Camden LGA.

Camden Council

Following release of the Code, Council again formally sought an exemption from application of this part of the Code sighting concerns over density and character impacts particularly in existing residential areas.

On 5 July 2018, the DPE formally gazetted an amendment to *State Environmental Planning Policy (Exempt and Complying Development Codes) 2008* (Codes SEPP) to defer its application to the Camden LGA for a 12 month period.

The deferral provides the opportunity for Council to review its LEP to ensure appropriate controls are in place prior to the conclusion of the 12 month period.

The Planning Proposal aims to ensure that these controls are in place prior to the cessation of the 12 month period.

Effects of the Housing Code

Camden Council is one of the fastest growing Councils in Greater Sydney. In 2016 – 2017, the population of Camden grew by 8.4%, and is double the growth of City of Sydney at 4% and Parramatta at 3.6% (ABS, 2018).

Camden is also providing a significant number of dwellings to accommodate for this growth. From 2013 – 2017, development applications in the Camden LGA grew by 57% (from 1,183 to 1,793). A large portion of these approvals relate to residential development.

Camden Council is carefully managing this rapid growth through a combination of Council policies and planning controls. The Housing Code will undermine Council's ability to control this growth leading to density, infrastructure provision and neighbourhood character impacts. These are further discussed below:

Density Concerns

Secondary dwellings, dual occupancies and multi dwelling housing have become increasingly popular in the last four years. From 2013 – 2017, development approvals in the Camden LGA for secondary dwellings and dual occupancies rose by approximately 294% and 814% respectively and in 2018 alone, approvals for these housing types are at 43 and 42 respectively. (see **Figure 2**). This shift towards smaller dwellings is driven by factors such as housing affordability and increase in land values.

Camden Council

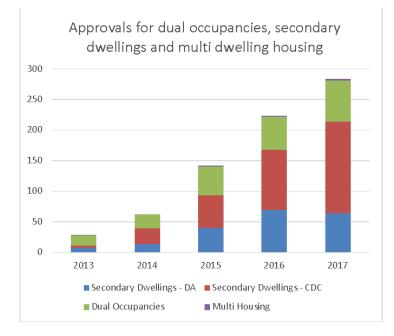


Figure 2: Approvals of dual occupancies, secondary dwellings and multi dwelling housing between 2013 - 2017

The Housing Code is likely to further increase the number of dual occupancies and multi dwelling housing by streamlining the approval process and by allowing these types of developments on lots smaller than what is currently permitted in Council's controls.

Under the Housing Code, the mandated minimum lot size of 400sqm will enable development of an additional 8,000 approximate lots, that would previously not have met minimum lot size requirements for dual occupancy development.

At a take up rate of 50%, an additional 4,000 dwellings could be constructed under Camden LEP 2010 (outside of the Growth Areas). These additional 4,000 dwellings equate to approximately 12,000 new residents across the LGA.

This unplanned growth will have density impacts across the Camden LGA, and particularly on the character of established and newer release areas such as Elderslie and Spring Farm.

Infrastructure Provision

The Camden Contributions Plan 2011 (Camden CP) enables the collection of funds to provide infrastructure for the expected community. The Camden CP applies to land outside of the Growth Areas. The contribution rates and identified infrastructure, contained in the Camden CP are calculated according to Camden's forecast population.

Under the Ministerial Direction dated 21 August 2012, restrictions were placed on Councils as to the amount of monies that could be collected under existing contributions plans.

Camden Council

At this time the Camden CP was "grandfathered" by the Ministerial Direction to protect the collection of monies in areas such as Elderslie and Spring Farm where the rate significantly exceeded the mandated cap.

The grandfathering of the Camden CP significantly restricts Council's ability to review the CP to consider increases in residential densities, that may be created as a result of the Housing Code.

Whilst Council could still collect monies under the CP there would be an under provision of infrastructure for the population generated, as the funds collected can only be spent on items within the plan.

Camden Local Planning Panel (CLPP)

In accordance with the Ministerial Directions dated 23 February 2018, Council is required to refer planning proposals to the Camden Local Planning Panel (formally IHAP) after 1 June 2018. The Planning Proposal was submitted to CLPP for information on 21 August 2018.

PART 1 - OBJECTIVES AND INTENDED OUTCOMES

The aim of this Planning Proposal is to ensure that appropriate controls are in place to ensure the effective management of low rise medium density development once the Housing Code comes into effect.

The controls help ensure that sufficient space can be provided to accommodate for setbacks, private open space, ancillary buildings and driveway access while still maintaining the amenity and character of neighbourhoods outside of the Growth Areas.

The proposed controls seek to reinforce the principles contained in Council's Rural Land Strategy by protecting Council's important agricultural land and ensuring that density and development are facilitated in the right locations.

Further, the proposed amendments will satisfy objectives 2(a), (b), and (h) of the Camden LEP 2010 which are to ensure that:

- Camden retains its valued character, traditional qualities and scenic qualities;
- new communities are planned and developed in an orderly manner; and
- recreation needs of all existing and future residents of Camden are appropriately planned for.

The amendments will provide sustainable growth compatible with the character of the established and transitioning areas of the Camden LGA are maintained.

Camden Council

PART 2 – EXPLAINATION OF PROVISIONS

The Planning Proposal recommends that Camden LEP 2010 is amended by inserting clause 4.1D Minimum lot sizes for dual occupancies and multi dwelling housing. The proposed will introduce:

- Dual occupancies:
 - A 600sqm minimum lot control or 800sqm on corner lots;
 - A 18m frontage control where dwellings are directly behind one another or 22m where dwellings are side by side;
- Multi dwelling housing:
 - o A 1,500sqm minimum lot control; and
 - A 25m minimum frontage control.

A comparison table of the Housing Code, existing controls in Camden DCP 2011 and proposed controls in the draft Planning Proposal are contained in **Figure 3**.

	Comparisor	Table of Controls			
	Housing Code	Camden DCP 2011	Proposed LEP Controls		
Dual Occupancies	400sqm	600sqm or 800sqm for corner lots	600sqm or 800sqm for corner lots		
	12m minimum frontage	22m minimum frontage	18m (side by side) 22m (one behind other)		
Multi Dwelling Housing	600sqm	25m frontage (no minimum lot control)	1,500sqm		
	18m minimum frontage		25m minimum frontage		

Figure 3: Comparison table for controls for dual occupancies and multi dwelling housing.

The proposed controls will only apply in zones which currently permit these types of developments. In this instance, the proposed dual occupancy controls will apply to all residential and rural zones. The multi dwelling housing controls will apply to R1 General Residential, R3 Medium Density Residential and B4 Mixed Use zones.

It is noted that the proposed amendments only apply to land zoned under the Camden LEP 2010. *State Environmental Planning Policy (Sydney Region Growth Centres) 2006* (Growth Centres SEPP) contain minimum lot sizes and minimum lot frontage for dual occupancies and

Camden Council

Amendment to include minimum lot sizes for low rise medium density housing

multi dwelling housing. The proposed controls do not seek to amend the existing controls contained in this SEPP. Development Applications submitted in the Growth Areas will continue to be assessed according to the controls specified in the Growth Centres SEPP.

PART 3 - JUSTIFICATION

SECTION A - NEED FOR THE PLANNING PROPOSAL

1. Is the planning proposal a result of any strategic study or report?

No. However, the Planning Proposal is a result of Council's recognition that the Housing Code would significantly increase the popularity of low rise medium density housing in an unplanned manner.

An explanation of the numerical controls, and how Council arrived to these numbers are contained below:

Minimum Lot Size Justification

Dual Occupancies

The Camden DCP 2011 currently allows dual occupancies to be constructed on lots greater than 600sqm or 800sqm where the proposed development is on a corner site.

The Housing Code permits dual occupancies to be constructed on lots:

- 1. With a minimum lot area of 400sqm; or
- 2. The minimum lot area specified for dual occupancies in the environmental planning instrument (Camden LEP) that applies to the land concerned.

The Housing Code stipulates that where a LEP has a larger minimum lot size than that identified in the Code, it is the LEP minimum lot size which applies to the proposed development. A DCP control is not taken into consideration.

The Housing Code permits dual occupancy development on 400 sqm lots, as Council currently has no minimum lot size control for dual occupancies within the Camden LEP it is this minimum lot size that would apply. It is therefore proposed to insert the minimum lot size control of 600 sqm and 800 sqm (corner sites) for dual occupancy development into the Camden LEP 2010.

Multi Dwelling Housing

The Camden DCP 2011 does not currently contain any minimum lot size controls for multi dwelling developments. Instead, the DCP requires lots comply with minimum lot frontage requirements.

The Housing Code will introduce minimum lot requirements and permits multi dwelling housing on lots:

1. With a minimum lot area of 600sqm; or

Camden Council

Amendment to include minimum lot sizes for low rise medium density housing

2. The minimum lot area specified for multi dwelling housing in the environmental planning instrument (Camden LEP) that applies to the land concerned.

The Planning Proposal seeks to incorporate a minimum lot size of 1,500sqm for multi dwelling housing. This control will apply to R1 General Residential, R3 Medium Density Residential and B4 Mixed Use zones.

In determining the minimum lot size, Council officers have reviewed four other Sydney Councils' controls and the existing lots requirements in Oran Park and Camden Growth Areas.

As shown in the comparison table in **Figure 4**, there is no numerical consistency between Councils. It is noted however that the majority of minimum lot sizes are 1,000sqm or greater.

Comparison of minimum lot sizes for multi dwelling housing				
Council	Environmental Planning Instrument	Minimum Lot Size		
Camden – Oran Park	SEPP (Sydney Region Growth Centres) 2006	1,500sqm		
Camden – Camden Growth Areas	SEPP (Sydney Region Growth Centres) 2006	1,500sqm in lower density bands		
Canterbury - Bankstown Council	Bankstown LEP 2015	1,200sqm		
Blacktown City Council	Blacktown LEP 2015	1,800sqm (in R3 zones) Or Min. lot width of 20m (all other zones)		
Campbelltown City Council	Campbelltown (Sustainable City) DCP 2015	700sqm		
Liverpool City Council	Liverpool DCP 2008	1,000sqm or 650sqm for smaller housing product.		

Figure 4: Comparison of minimum lot size controls for multi dwelling developments

The proposed minimum lot size of 1,500 sqm is consistent with the current control contained in the Oran Park and Camden Growth Centres SEPP and will offer a consistent approach to multi dwelling housing across the LGA.

Camden Council

The proposed minimum lot size of 1,500 sqm is larger than the minimum lot size contained in the Housing Code. However, it is considered that larger lots can provide better design outcomes such as building separation, open space, landscaping, solar access, cross ventilation and car parking.

Minimum Frontage Justification

Dual Occupancies

The Camden DCP 2011 requires a minimum frontage of 22m or greater for a dual occupancy. The Housing Code requires a minimum frontage of 12m for a dual occupancy.

The Planning Proposal will introduce frontage controls of 18m and 22m in the Camden LEP 2010. The 18m frontage control is designed to permit a dual occupancy where one dwelling is built behind the other. The 18m frontage allows for a 15m dwelling frontage and a 3m wide access handle (driveway) to permit vehicular access to the dwelling at the rear.

The draft Planning Proposal will also introduce a 22m frontage control for dual occupancies in a side by side formation. This frontage width is consistent with the existing control contained in the Camden DCP 2011.

Multi Dwelling Housing

The Camden DCP 2011 requires a minimum frontage of 25m for small multi dwelling developments with direct street access. To provide consistency, this control will also be introduced into the Camden LEP 2010.

The 25m minimum frontage will provide sufficient space for landscaping, streetscape, front entry, driveway and/or pedestrian access.

2. Is the Planning Proposal the best means of achieving the objectives or intended outcomes, or is there a better way?

Yes. An amendment to Camden LEP 2010 to introduce minimum lot sizes is considered the best means of achieving the objectives and outcomes specified in Part 1 of this section.

There are no other relevant means of accommodating lot size requirements which would be considered by both development applications and Complying Development Certificates (CDCs).

3. Is there a net community benefit?

Given the minor nature of the proposed amendment, it is not considered that a Net Community Benefit Test needs to be undertaken. The matters addressed in the Planning Proposal strengthen the Camden LEP 2010 by providing consistent and robust minimum lot controls for dual occupancies and multi dwelling housing.

Camden Council

SECTION B – RELATIONSHIP TO STRATEGIC PLANNING FRAMEWORK

4. Is the Planning Proposal consistent with the objectives and actions contained within the applicable regional or sub-regional strategy?

A Metropolis of Three Cities – The Greater Sydney Region Plan

A Metropolis of Three Cities is the first Regional Plan developed by the Greater Sydney Commission. The Plan provides a vision and actions for managing growth in Greater Sydney and enhancing its status as a global city. The Plan envisions Sydney as three cities connected by transport links. Camden is located in the Western City.

The Planning Proposal is consistent with the following objectives of the Greater Sydney Region Plan:

4. Liveability:

Objective 10 Greater Housing Supply

Objective 11 Housing Is More Diverse and Affordable

Objective 12 Great Places that Bring People Together

Comment: The Planning Proposal does not remove permissibility of any form of housing forms. Instead it aims to create better quality developments and well designed neighbourhoods for the better of the community. The majority of Camden's housing supply is of single detached housing, in this instance the proposal will not significantly impact on housing supply or Camden's ability to meet housing targets.

6. Sustainability:

Objective 26 A cool and green parkland city in the South Creek Corridor

Objective 30 Urban tree canopy cover is increased

Comment: The larger lots enable more space to accommodate for high quality landscaping and more usable open space. The amendments will contribute to the green parkland city land the South Creek Corridor and play a role in maintaining tree canopy cover.

6. Sustainability:

Objective 28 Scenic and cultural landscapes are protected

Objective 29 Environmental, social and economic values in rural areas are protected and enhanced

Comment: Council has recently endorsed a Rural Lands Strategy. The Strategy aims to ensure that Camden's remaining agricultural land is protected and to ensure that the important scenic landscapes which make Camden unique are retained. The Strategy will work in conjunction with the above objectives to ensure that Camden's important landscapes and rural areas are protected.

Camden Council

Page 10

The Planning Proposal is in keeping with Camden's Rural Lands Strategy by encouraging growth in appropriate residential locations to reduce landuse conflicts, maintain significant views and create developments in keeping with the prevailing neighbourhood character.

Western City District Plan

The GSC released the Western City Plan in March 2018. The Western City District Plan provides subregional objectives which steam from the Sydney Regional Plan. The document also provides a list of Planning Priorities, these priorities work together to create a liveable, vibrant Western City.

The Planning Proposal is consistent with *3. Liveability* - *W5 Providing housing supply, choice and affordability with access to jobs, services and public transport* of the Western City Plan:

Comment: The Western City District Plan notes that new housing is important to meet the needs of Greater Sydney, however this housing must be in the right place to meet the demand for different housing types, tenure, price points, preferred locations and design. More importantly, the District Plan notes that Council is in the best position to determine which areas are best to accommodate for medium density housing and would benefit from DPE's Housing Code.

The Planning Proposal amendments will also work in conjunction with the housing strategies required under the District Plan. The housing strategies are to:

- make provision for the anticipated growth associated with the 0–5 and 6–10 year housing targets (when agreed);
- align projected growth with existing and proposed local infrastructure and open space improvements (refer to Planning Priorities W1, W3 and W18);
- identify the right locations for growth, including areas that are unsuitable for significant change in the short to medium term;
- identify capacity to contribute to the District's 20-year strategic housing target;
- inform the Affordable Rental Housing Target Schemes for development precincts; and
- coordinate the planning and delivery of local and State infrastructure.

By introducing the controls, Council aims to allow medium density housing in appropriate locations and to enable Council to meet their housing targets. The controls do not prohibit housing, instead it ensures that developments are sufficient to provide the infrastructure and services needed for medium density development.

Camden Council

Amendment to include minimum lot sizes for low rise medium density housing

5. Is the planning proposal consistent with the local council's Community Strategic Plan, or other local strategic plan?

Yes. The Planning Proposal is consistent with Council's Community Strategic Plan, *Camden 2040*.

6. Is the planning proposal consistent with applicable state environmental planning policies?

Yes. The Planning Proposal is consistent with the relevant State Environmental Planning Policies and deemed State Environmental Policies. These Policies have been addressed at **Appendix 1** to this Planning Proposal.

7. Is the planning proposal consistent with applicable Ministerial Directions (S9.1Directions)?

Yes. The Planning Proposal is consistent with the applicable Ministerial Directions (S9.1 Directions).

The S9.1 directions applicable to the Planning Proposal have been addressed at **Appendix 2** of this Planning Proposal.

SECTION C - ENVIRONMENTAL, SOCIAL AND ECONOMIC IMPACT

8. Is there any likelihood that critical habitat or threatened species, populations or ecological communities, or their habitats, will be adversely affected as a result of the proposal?

There is no likelihood of any adverse effect on any critical habitat or threatened species, population or ecological communities, or their habitats, as a result of the proposal.

9. Are there any other likely environmental effects as a result of the Planning Proposal and how are they proposed to be managed?

Given the minor nature of the proposal, there are no likely environment effects.

10. How has the Planning Proposal adequately addressed any social and economic effects?

The proposal is unlikely to create any social or economic effects. In some cases, lots may not be able to develop multi dwelling housing as a result of the Planning Proposal. These lots will require amalgamation for further development. However, the benefits of introducing these minimum lot sizes result in significant social benefits for the greater community and are considered to outweigh the negatives.

SECTION D - STATE AND COMMONWEALTH INTERESTS

11. Is there adequate public infrastructure for the planning proposal?

Camden Council

The proposal is unlikely to generate any need for additional public infrastructure.

12. What are the views of State and Commonwealth public authorities consulted in accordance with the Gateway determination?

No consultation with State or Commonwealth agencies have been carried out to date. Council will consult with any public agencies and the community as directed by the Gateway Determination.

PART 4 – MAPPING

The Planning Proposal will not require any changes to the mapping.

PART 5 - COMMUNITY CONSULTATION

The Planning Proposal and draft LEP amendments will be publicly exhibited for a period of 28 days or in accordance with the Gateway Determination. A notification will be in accordance with the directions of the Gateway Determination. Notification of the Proposal will also be placed in the local newspaper and the exhibition material available at:

- Oran Park Administration Centre, 70 Central Avenue, Oran Park (Hard Copy);
- Oran Park Library, 72 Central Avenue, Oran Park (Hard Copy);
- Narellan Library, Queen Street, Narellan (Hard Copy);
- Camden Library, John Street, Camden (Hard Copy); and
- Council website for the length of the exhibition period (Electronic Copy).

At the conclusion of the exhibition period, a report will be submitted back to Council detailing the submissions received.

PART 6 – PROJECT TIMEFRAME

	Aug. 2018	Sep. 2018	Oct. 2018	Nov. 2018	Dec. 2018	Jan. 2019	Feb. 2019
Anticipated commencement date (date of Gateway determination)							
Timeframe for government agency consultation (pre and post exhibition as required by Gateway determination)							
Commencement and completion dates for public exhibition period							
Timeframe for consideration of submissions							
Timeframe for the consideration of a proposal post exhibition							
Date of re-submission to the department to finalise the LEP							
Anticipated public exhibition of amendment to Camden LEP 2010							

Camden Council

APPENDICES

Appendix 1: Consistency against State Environmental Planning Policies

Appendix 2: S9.1 Directions

Appendix 3: Council Report and Minutes

Camden Council

APPENDIX 1: CONSISTENCY AGAINST STATE ENVIRONMENTAL PLANNING POLICIES

Otata Frankram ()	A	C	C
State Environmental Planning Policy	Applicable to this Proposal?	Comment	Consistent
Standard Instrument (Local Environmental Plans) Order 2006	Yes	The proposal intends to introduce a new clause into the Camden LEP 2010 but is generally consistent with the standard instrument.	Yes
Standard Instrument— Principal Local Environmental Plan	Yes	The proposal intends to introduce a new clause into the Camden LEP 2010 but is generally consistent with the standard instrument.	Yes
State Environmental Planning Policy No 1—Development Standards	No	This policy is not applicable to the Planning Proposal.	N/A
State Environmental Planning Policy No 19—Bushland in Urban Areas	No	This policy is not applicable to the Planning Proposal.	N/A
State Environmental Planning Policy No 21—Caravan Parks	No	This policy is not applicable to the Planning Proposal.	N/A
State Environmental Planning Policy No 30—Intensive Agriculture	No	This policy is not applicable to the Planning Proposal.	N/A
State Environmental Planning Policy No 33—Hazardous and Offensive Development	Yes	This SEPP applies to the state, however, the proposal is not hazardous or offensive. This Planning Proposal is not inconsistent with the SEPP.	Yes
State Environmental Planning Policy No 36—Manufactured Home Estates	N/A	This policy does not apply to the Camden LGA.	N/A
State Environmental Planning Policy No 44—Koala Habitat Protection	N/A	This policy does not apply to the Camden LGA.	N/A
State Environmental Planning Policy No 47—Moore Park Showground	N/A	This policy does not apply to the Camden LGA.	N/A
State Environmental Planning Policy No 50—Canal Estate Development	N/A	This policy does not apply to the Camden LGA.	N/A
State Environmental Planning Policy No 52—Farm Dams and Other Works in Land and Water Management Plan Areas	No	Not applicable to this Planning Proposal.	N/A
State Environmental Planning Policy No 55—Remediation of Land	Yes	This Planning Proposal will not modify the need to consider	Yes

Camden Council

Page 16

Ċ	S
٢	ב
۵	۲
C	7

Amendment to include minimum lot sizes for low rise medium density housing

State Environmental Planning Policy	Applicable to this Proposal?	Comment	Consistent
		contaminated land during the assessment process	
State Environmental Planning Policy No 62—Sustainable Aquaculture	No	Not applicable to this Planning Proposal.	N/A
State Environmental Planning Policy No 64—Advertising and Signage	No	This policy is not applicable to the Planning Proposal.	N/A
State Environmental Planning Policy No 65—Design Quality of Residential Apartment Development	No	This policy is not applicable to the Planning Proposal.	N/A
State Environmental Planning Policy No 70—Affordable Housing (Revised Schemes)	No	This policy is not applicable to the Planning Proposal.	N/A
State Environmental Planning Policy (Affordable Rental Housing) 2009	No	This policy is not applicable to the Planning Proposal.	N/A
State Environmental Planning Policy (Educational Establishments and Child Care Facilities) 2017	No	This policy is not applicable to the Planning Proposal.	N/A
State Environmental Planning Policy (Building Sustainability Index: BASIX) 2004	No	Not applicable to this Planning Proposal.	N/A
State Environmental Planning Policy (Coastal Management) 2018	No	This policy does not apply to the Camden LGA.	N/A
State Environmental Planning Policy (Exempt and Complying Development Codes) 2008	Yes	The proposal seeks to call upon the Housing Code requirement to consider Council's minimum lot sizes and is not inconsistent with the applications of this SEPP.	Yes
State Environmental Planning Policy (Housing for Seniors or People with a Disability) 2004	No	This policy is not applicable to the Planning Proposal.	N/A
State Environmental Planning Policy (Infrastructure) 2007	No	This policy is not applicable to the Planning Proposal.	N/A
State Environmental Planning Policy (Kosciuszko National Park—Alpine Resorts) 2007	N/A	This policy does not apply to the Camden LGA.	N/A

Camden Council

Amendment to include minimum lot sizes for low rise medium density housing

State Environmental Planning Policy	Applicable to this Proposal?	Comment	Consistent
State Environmental Planning Policy (Integration and Repeals) 2016	No	This policy is not applicable to the Planning Proposal.	N/A
State Environmental Planning Policy (Kumell Peninsula) 1989	N/A	This policy does not apply to the Camden LGA.	N/A
State Environmental Planning Policy (State Significant Development) 2005	No	This policy is not applicable to the Planning Proposal.	N/A
State Environmental Planning Policy (Mining, Petroleum Production and Extractive Industries) 2007	No	This policy is not applicable to the Planning Proposal.	N/A
State Environmental Planning Policy (Miscellaneous Consent Provisions) 2007	No	This policy is not applicable to the Planning Proposal.	N/A
State Environmental Planning Policy (Penrith Lakes Scheme) 1989	N/A	This policy does not apply to the Camden LGA.	N/A
State Environmental Planning Policy (Rural Lands) 2008	No	This policy is not applicable to the Planning Proposal.	N/A
State Environmental Planning Policy (State and Regional Development) 2011	No	This policy is not applicable to the Planning Proposal.	N/A
State Environmental Planning Policy (Sydney Drinking Water Catchment) 2011	No	This policy is not applicable to the Planning Proposal.	N/A
State Environmental Planning Policy (Sydney Region Growth Centres) 2006	No	This policy is not applicable to the Planning Proposal.	N/A
State Environmental Planning Policy (Three Ports) 2013	N/A	This policy does not apply to the Camden LGA.	N/A
State Environmental Planning Policy (Urban Renewal) 2010	No	This policy is not applicable to the Planning Proposal.	N/A
State Environmental Planning Policy (Vegetation in Non- Rural Areas) 2017	No	This policy is not applicable to the Planning Proposal.	N/A
State Environmental Planning Policy (Western Sydney Employment Area) 2009	N/A	This policy does not apply to the Camden LGA.	N/A
State Environmental Planning Policy (Western Sydney Parklands) 2009	N/A	This policy does not apply to the Camden LGA.	N/A
Sydney Regional Environmental Plan No 8 (Central Coast Plateau Areas)	N/A	This policy does not apply to the Camden LGA.	N/A

Camden Council

Ç	N
C	2
	ב
٥	
C)

Amendment to include minimum lot sizes for low rise medium density housing

State Environmental Planning Policy	Applicable to this Proposal?	Comment	Consistent
Sydney Regional Environmental Plan No 9— Extractive Industry (No 2— 1995)	No	This policy is not applicable to the Planning Proposal.	N/A
Sydney Regional Environmental Plan No 16— Walsh Bay	N/A	This policy does not apply to the Camden LGA.	N/A
Sydney Regional Environmental Plan No 18— Public Transport Corridors	No	This policy is not applicable to the Planning Proposal.	N/A
Sydney Regional Environmental Plan No 20— Hawkesbury-Nepean River (No 2—1997)	No	This policy is not applicable to the Planning Proposal.	N/A
Sydney Regional Environmental Plan No 24— Homebush Bay Area	N/A	This policy does not apply to the Camden LGA.	N/A
Sydney Regional Environmental Plan No 26— City West	N/A	This policy does not apply to the Camden LGA.	N/A
Sydney Regional Environmental Plan No 30—St Marys	N/A	This policy does not apply to the Camden LGA.	N/A
Sydney Regional Environmental Plan No 33— Cooks Cove	N/A	This policy does not apply to the Camden LGA.	N/A
Sydney Regional Environmental Plan (Sydney Harbour Catchment) 2005	N/A	This policy does not apply to the Camden LGA.	N/A

Camden Council

No.	Title	Comment
1 – E	mployment and Resources	
1.1	Business and Industrial Zones	The amendments will not impact on the continued viability of the B4 zone or on its ability to provide further commercial opportunities.
1.2	Rural Zones	The purpose of the amendments are to mitigate impacts associated with residential development on existing agricultural land uses and provide better quality developments to reduce potential land use conflicts.
1.3	Mining, Petroleum Production and Extractive Industries	Not applicable
1.4	Oyster Aquaculture	Not applicable
1.5	Rural Lands	Not applicable
2 – E	nvironment and Heritage	
2.1	Environment Protection Zones	The amendments aim to conserve and enhance environmentally sensitive areas by ensuring that sufficient space is provided for setbacks from significant areas.
2.2	Coastal Protection	Not applicable
2.3	Heritage Conservation	Consistent
2.4	Recreation Vehicle Areas	Not applicable
2.5	Application of E2 and E3 Zones and Environmental Overlays in Far North Coast LEPs	Not applicable
3–H	ousing Infrastructure and Urban Developn	nent
3.1	Residential Zones	The purpose of the amendments is to provide good quality medium density development on suitable sites. It seeks to maintain the low density character of established neighbourhoods in Camden

APPENDIX 2 : S117 DIRECTIONS

Camden Council

Page 20

ORD02

Amendment to	include minii	m

No.	Title	Comment	
		whilst still facilitating housing growth through DPE's Housing Code.	
3.2	Caravan Parks and Manufactured Home Estates	Consistent	
3.3	Home Occupations	Consistent	
3.4	Integrating Land Use and Transport	Consistent	
3.5	Development Near Licensed Aerodromes	Not applicable	
3.6	Shooting Ranges	Not applicable	
4 – H	azard and Risk		
4.1	Acid Sulfate Soils	A detailed assessment will still be required to ensure developments do not affect acid sulfate soils.	
4.2	Mine Subsidence and Unstable Land	Consistent	
4.3	Flood Prone Land	A detailed assessment will still be required to ensure developments do not affected by flooding.	
4.4	Planning for Bushfire Protection	A detailed assessment will still be required to ensure developments do not affected by bushfire risk	
5 – R	egional Planning		
5.1	Implementation of Regional Strategies	The Planning Proposal is consistent with the relevant goals, directions and actions of the Western City District Plan and the Greater Sydney Region Plan.	
5.2	Sydney Drinking Water Catchments	Not applicable	
5.3	Farmland of State and Regional Significance on the NSW Far North Coast	Not applicable	
5.4	Commercial and Retail Development along the Pacific Highway, North Coast	Not applicable	
5.8	Second Sydney Airport, Badgerys Creek	Not applicable	


Camden Council

No.	Title	Comment
5.9	North West Rail Link Corridor Strategy	Not applicable
6 – Lo	ocal Plan Making	
6.1	Approval and Referral Requirements	Consistent
6.2	Reserving Land for Public Purposes	Not applicable
6.3	Site Specific Provisions	The amendment has been introduced to reduce the need for unnecessary site specific controls. It is considered that all sites, suitable for medium density development will be able to do so under these amendments.
7 – Metropolitan Planning		1
7.1	Implementation of A Metropolis of Three Cities	Consistent

Camden Council

APPENDIX 3: COUNCIL MEETING REPORT AND MINUTES

Camden Council

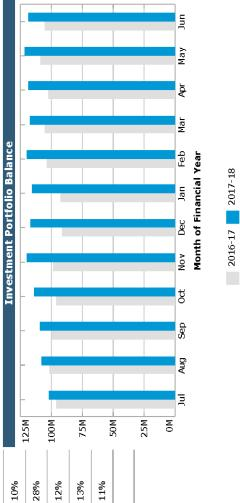


Attachments for the Ordinary Council Meeting held on 24 July 2018 - Page 55

-
Ľ
6 U
ž
U
IJ
Ť
4

ORD03

Investment Holdings			Sources of Funds
Amou	Amount (\$)	Current Yield (%)	Amount (\$)
Cash 5,000,	5,000,000.00	1.70	Section 7.11 Developer Contributions 63,160,771
Term Deposit 113,700,000.00	,000.00	3.02	Restricted Grant Income 1,345,492
118,700,000.00	00.000		Externally Restricted Reserves 13,020,789
			Internally Restricted Reserves 25,891,286
Detailed Maturity Profile			General Fund 15,281,662
			Total Funds Invested 118.700.000
Amou	Amount (\$)		
00. Cash + Managed Funds 5,0	5,000,000	4%	 Councils investment portgoio has reduced by 5.5.0m since the May reporting period. The decrease primarily relates to payments for capital works and operational expenses for the decrease of the decrease of the
01. Less Than 30 Days 12,5	12,500,000	11%	 June period. The source of tunds invested are indicative only, due to Council's annual financial reports still being finalised for 30 June 2018
02. Between 30 Days and 60 Days	12,500,000	11%	
03. Between 60 Days and 90 Days	12,000,000	10%	Investment Portfolio Balance
04. Between 90 Days and 180 Days	33,500,000	28%	
05. Between 180 Days and 365 Days 13,7	13,700,000	12%	



16,000,000 13,500,000 118,700,000



epures

Attachments for the Ordinary Council Meeting held on 24 July 2018 - Page 56

06. Between 365 Days and 3 Years 07. Between 3 Years and 5 Years

Indivi	Individual Institutional Exposu	tional Expo	sures			Individual Institutional Exposure Charts
						NOS
Parent Group	Exposure (\$M)	Credit Rating	Policy Limit	Actual	Capacity	40M
AMP Bank	6.00M	A-1, A	40.00%	5.05%	41.48M	
Bank of Queensland	20.50M	A-2, BBB+	35.00%	17.27%	21.05M	30M
Bendigo and Adelaide Bank	1.50M	A-2, BBB+	15.00%	1.26%	16.30M	
Commonwealth Bank of Australia	28.50M	A-1+, AA-	40.00%	24.01%	18.98M	20M
ING Group (Foreign Sub)	3.50M	A-1*, A-*	5.00%	2.95%	2.44M	1
Macquarie Group	1.00M	A-1, A	35.00%	.84%	40.55M	
Members Equity Bank	1.00M	A-2, BBB	35.00%	.84%	40.55M	MO
National Australia Bank	24.00M	A-1+, AA-	40.00%	20.22%	23.48M	AMP BEN BOQ CBA ING MAC MEB NAB Rabo RUR SUN WBC
Rabobank Aus (Foreign Sub)	3.20M	A-1*, A+*	5.00%	2.70%	2.73M	Investment Policy Limit
Rural Bank	11.00M	A-2, BBB+	35.00%	9.27%	30.55M	
Suncorp Bank	4.00M	A-1, A+	40.00%	3.37%	43.48M	
Westpac Group	14.50M	A-1+, AA-	40.00%	12.22%	32.98M	
	118.70M					CBA-BWA 24.01% BoQ 17.27%
*Council's investment policy limits investments in foreign subsidiary APRA to a maximum 5% of the total portfolio in any single entity	stments in for ortfolio in any	eign subsidia single entity		banks which are monitored by	nitored by	AMP 5.05% NAB 20.22%
Council's portfolio is within its individual institutional investment policy limits.	il institutional i	nvestment p	olicy limits.			SUN 3.37% Other 8.59% RUR 9.27%
Council's portfolio is within its term to maturity investment policy limits.	maturity inves	tment policy	limits.			
Council's portfolio complies with the NSW Ministerial Investment Order.	3W Ministerial	Investment C	Irder.			

ORD03

7 Aug17 Sep17 Oct17 Nov17 Dec17 Portfolio Portfolio Portfolio Portfolio Portfolio Portfolio Portfolio Portfolio	Interest Summary as of June 20 Number of Investments	Camden Council Performance Summary - June 2018				Textoorten De	o a cura de la cura de	csunden
3.5% 3.0% 3.5% 3.0% 340 3.0% 3.0% 3.0% 3.0% 3.0% 3.0% 1.70% 1.70% 1.70% 5.10% 1.5% 1.5% 5.10% 0.0% 1.5% 1.10% 1.5% 0.0% 2.10% 1.0% 0.0% 1.194% 1.0% 0.0% 1.194% 1.0% 0.0% 1.194% 1.0% 0.0% 1.194% 1.0% 0.0% 1.194% 1.0% 0.0% 1.194% 0.0% 0.0% 1.194% 0.0% 0.0% 1.194% 0.0% 0.0% 1.194% 0.0% 0.0% 1.194% 0.0% 0.0% 1.194% 0.0% 0.0% 1.194% 0.0% 0.0% 1.196% 0.0% 0.0% 1.196% 0.0% 0.0% 1.196% 0.0% 0.0% 1.196% 0.0% 0.0% 1.196% 0.0% 0.0% 1.196% 0.0% 0.0% 1.196% 0.0% 0.0% 1.196% 0.0% 0.0% 1.196%	nterest Summary as of June 20 lumber of Investments							
94 3.0 % 340 2.5 % 3.0 % 3.0 % 3.0 % 3.0 % 3.0 % 3.0 % 3.0 % 3.0 % 3.0 % 3.0 % 3.0 % 1.7 % 5.10 % 1.5 % 5.10 % 1.5 % 5.10 % 1.5 % 0.0 % 0.5 % 0.1 % 0.0 % 1.94 % 0.0 % 0.1 % <	umber of Investments	18			3.5%	_	-	-
340 2.5% 3.02% 2.0% 1.70% 1.5% 5.10% 1.5% 5.10% 1.5% 5.10% 1.5% 5.10% 1.5% 5.10% 1.5% 5.10% 1.5% 5.10% 1.5% 1.5% 1.5% 0.5% 0.5% 0.1% 0.5% 0.1% 0.5% 0.1% 0.0% 1.94% 0.0% 1.94% 0.0% 1.94% 0.0% 1.94% 0.0% 1.94% 0.0% 1.94% 0.0% 1.94% 0.0% 1.94% 0.0% 0.194 0.0% 0.194 0.0% 0.104 0.0% 0.105 0.0% 0.106 0.0% 0.106 0.0% 0.106 0.0% 0.106 0.0% 0.106 0.0% 0.106 0.0% 0.106 0.0%				94	3.0%			
3.02% 3.02% 1.70% 1.70% 5.10% 1.70% 1.70% 1.70% 2.40% 0.6% 2.40% 0.6% 2.40% 0.6% 1.0% 0.5% 1.0% 0.5% 0.5% 0.5% 1.94% 0.0%	verage Days to Maturity			340	2.5%			
1.70% 1.5% 5.10% 1.9% 1.9% 1.0% 2.40% 0.0% 1.94% 0.0% 0.0% 0.17 2.10% 0.0% 1.94% 0.0% 0.1% 0.0% 0.1% 0.0% 0.1% 0.0% 0.1% 0.0% 0.1% 0.0% 0.1% 0.0% 0.1% 0.0% 0.1% 0.0% 0.1% 0.0% 0.117 Augi7 1.50% 0.0% 1.50% 0.0% 1.50% 0.0% 1.50% 0.0% 1.50% 0.0% 1.50% 0.0% 1.50% 0.0% 1.50% 0.0% 1.50% 0.0% 1.50% 0.0% 1.50% 0.0% 1.50% 0.0% 1.50% 0.0% 1.50% 0.0% 1.50% 0.0% 1.50% 0.0%	eighted Portfolio Yield			3.02%	2.0%			
5.10% 1.0% 1.0% 1.0% 2.40% 2.70% 0.5% 0.5% 1.94% 0.0% 0.5% 0.5% 1.94% 0.0% 0.5% 0.5% 1.94% 0.0% 0.5% 0.5% 1.94% 0.0% 0.5% 0.5% 1.94% 0.0% 0.5% 0.17 Nov17 Dect7 Jani8 1.50% 1.50% 1.5% Portfolio Budget During the 2017/2018 Financial Year Portfolio Portfolio AusBonc	3A Call Account			1.70%	1 50%			
2.40% 1.0% 1.0% 2.70% 0.5% 0.5% 1.94% 0.0% 0.17 2.07% 0.0% 0.17 1.94% 0.0% 0.17 2.18% 0.0% 0.17 1.50% 0.16% 0.16% 1.50% 1.50% 1.50% 1.50% 1.50% 1.50%	ghest Rate			5.10%	2			
2.70% 0.5% 1.94% 0.0% 1.94% 0.0% 2.07% 0.0% 2.18% 0.0% 1.50% 0.18% 1.50% 0.18% 1.50% 1.86% 1.86% 1.86% During the 2017/2018 Financial Year Portfolio Portfolio Portfolio Portfolio AusBonc	west Rate			2.40%	1.0%			
1.94% 0.0% 0.0% 0.17 Aug17 Sep17 Oct17 Nov17 Dec17 Jan18 I 2.07% 2.18% Jan17 Aug17 Sep17 Oct17 Nov17 Dec17 Jan18 I 1.50% 1.50% I.56% I.56% Itertorical Performance Summary Portfolio Portfolio AusBonc During the 2017/2018 Financial Year Portfolio AusBonc Portfolio AusBonc	udget Rate			2.70%	0.5%			
2.07% 2.07% 2.18% 2.18% 2.18% 2.18% 2.18% 2.18% 2.18% 2.18% 2.18% 2.18% 2.18% 2.18% 2.18% 2.18% 2.17% 2.18% 2.18% 2.18% 2.18% 2.18% 2.18% 2.18% 2.18% 2.18% 2.18% 2.17% 2.17% 2.17% 2.18% 2.17% 2.18% 2.18% 2.11%	erage BBSW (30 Day)			1.94%	Thur And 7	Now17	- c	Anr18 Mav18 Jun18
v) 2.18% 2.18% Budget 1.50% 1.50% Historical Performance Summary 1.86% Historical Performance Summary	erage BBSW (90 Day)			2.07%	(T Bruk	11 AONI	OT IR	
1.50% 1.86% Historical Performance Summary Portfolio AusBonc	erage BBSW (180 Day)			2.18%	Bontfolio	Run of the state	Auction	ag Tadav
1.86% Historical Performance Summary Portfolio	ficial Cash Rate			1.50%				
Portfolio	isBond Bank Bill Index			1.86%	Historical Performan	ce Summary		
						Portfolio	AusBond BB Index	Outperformance
Jun 2018 3.02%					Jun 2018	3.02%	1.86%	1.16%
June Cumulative Budget Budget Last 3 Months 3.00% 1.9	Jur		Budget	Budget	Last 3 Months	3.00%	1.98%	1.03%
General Fund \$113,228 \$1,501,882 \$1,400,000 \$1,500,000 Last 6 Months 2.99% 1.8			\$1,400,000	\$1,500,000	Last 6 Months	2.99%	1.86%	1.13%
Restricted \$180,000 \$1,949,151 \$1,220,000 \$1,900,000 Financial Year to Date 3.05% 1.7			\$1,220,000	\$1,900,000	Financial Year to Date	3.05%	1.78%	1.27%
Total \$293,228 \$3,451,033 \$2,620,000 \$3,400,000 Last 12 months 3.05% 1.7			\$2,620,000	\$3,400,000	Last 12 months	3.05%	1.78%	1.27%
*The Revised Budget is reviewed on a quarterly basis as part of the Budget Process	*The Revised Budget is reviewed	on a quarterly basi		dget Process				

Page 4 of 8.

Attachments for the Ordinary Council Meeting held on 24 July 2018 - Page 58

11-
6.5
1 du lui pui
()
came

Investment Holdings Report - June 2018

Camden Council

	Amount (\$)	Yield	Institution	Rating		Amount (\$)	Deal No.			Reference
	5,000,000.00	1.70%	Commonwealth Bank of Australia	A-1+		5,000,000.00	535548			
	5,000,000.00					5,000,000.00				
Term Deposits	osits									
Maturity Date	Amount (\$)	Rate	Institution	Credit Rating	Purchase Date	Amount plus Accrued Int (\$)	Deal No.	Accrued Interest (\$)	Coupon Frequency	Reference
2-Jul-18	1,000,000.00	2.50%	National Australia Bank	A-1+	2-Jan-18	1,012,328.77	536112	12,328.77	At Maturity	3051
2-Jul-18	1,000,000.00	2.50%	Bankwest	A-1+	5-Feb-18	1,010,000.00	536196	10,000.00	At Maturity	3063
4-Jul-18	1,000,000.00	2.50%	National Australia Bank	A-1+	3-Jan-18	1,012,260.27	536116	12,260.27	At Maturity	3052
9-Jul-18	1,500,000.00	2.50%	National Australia Bank	A-1+	8-Jan-18	1,517,876.71	536127	17,876.71	At Maturity	3054
11-Jul-18	1,500,000.00	2.55%	Bankwest	A-1+	18-Jan-18	1,517,186.30	536147	17,186.30	At Maturity	3058
16-Jul-18	2,000,000.00	2.50%	National Australia Bank	A-1+	17-Jan-18	2,022,602.74	536138	22,602.74	At Maturity	3057
16-Jul-18	1,500,000.00	2.50%	National Australia Bank	A-1+	22-Jan-18	1,516,438.36	536150	16,438.36	At Maturity	3059
23-Jul-18	1,500,000.00	2.55%	Bankwest	A-1+	25-Jan-18	1,516,452.74	536159	16,452.74	At Maturity	3060
25-Jul-18	1,500,000.00	2.50%	National Australia Bank	A-1+	31-Jan-18	1,515,513.70	536166	15,513.70	At Maturity	3061
30-Jul-18	1,000,000.00	2.60%	AMP Bank	A-1	1-Feb-18	1,010,684.93	536178	10,684.93	At Maturity	3062
1-Aug-18	1,000,000.00	4.15%	Bank of Queensland	A-2	5-Aug-14	1,037,179.45	535480	37,179.45	Annually	2738
7-Aug-18	1,000,000.00	2.50%	Rural Bank	A-2	7-Feb-18	1,009,863.01	536207	9,863.01	At Maturity	3064
8-Aug-18	1,000,000.00	2.60%	ME Bank	A-2	13-Feb-18	1,009,830.14	536234	9,830.14	At Maturity	3066
8-Aug-18	1,500,000.00	2.50%	Bankwest	A-1+	14-Feb-18	1,514,075.34	536235	14,075.34	At Maturity	3067
13-Aug-18	1,500,000.00	2.50%	Bankwest	A-1+	19-Feb-18	1,513,561.64	536244	13,561.64	At Maturity	3069
15-Aug-18	1,000,000.00	2.55%	Bankwest	A-1+	27-Feb-18	1,008,663.01	536312	8,663.01	At Maturity	3072
20-Aug-18	1,500,000.00	2.50%	Bankwest	A-1+	1-Mar-18	1,512,534.25	536333	12,534.25	At Maturity	3074
20-Aug-18	1,500,000.00	2.57%	National Australia Bank	A-1+	12-Mar-18	1,511,723.42	536425	11,723.42	At Maturity	3077
27-Aug-18	1,500,000.00	2.62%	Bank of Queensland	A-2	19-Mar-18	1,511,197.81	536445	11,197.81	At Maturity	3078
29-Aug-18	1,000,000.00	2.59%	National Australia Bank	A-1+	28-Mar-18	1,006,741.10	536468	6,741.10	At Maturity	3080

Attachment 1

ORD03

Attachments for the Ordinary Council Meeting held on 24 July 2018 - Page 59

Camden Council Investment Holdings Report - June 2018

ORD03

U apu	

erm veposits	OSILS									
Maturity Date	Amount (\$)	Rate	Institution	Credit Rating	Purchase Date	Amount plus Accrued Int (\$)	Deal No.	Accrued Interest (\$)	Coupon Frequency	Reference
3-Sep-18	1,500,000.00	2.56%	National Australia Bank	A-1+	3-Apr-18	1,509,363.29	536482	9,363.29	At Maturity	3081
5-Sep-18	1,000,000.00	2.40%	AMP Bank	A-1	9-Apr-18	1,005,457.53	536524	5,457.53	At Maturity	3082
10-Sep-18	1,000,000.00	2.65%	National Australia Bank	A-1+	10-Apr-18	1,005,953.42	536525	5,953.42	At Maturity	3083
12-Sep-18	1,500,000.00	2.70%	Bankwest	A-1+	11-Apr-18	1,508,987.67	536531	8,987.67	At Maturity	3084
17-Sep-18	1,500,000.00	2.70%	Bankwest	A-1+	12-Apr-18	1,508,876.71	536534	8,876.71	At Maturity	3085
19-Sep-18	1,500,000.00	2.60%	National Australia Bank	A-1+	22-Mar-18	1,510,791.78	536460	10,791.78	At Maturity	3079
24-Sep-18	1,000,000.00	2.70%	Bankwest	A-1+	16-Apr-18	1,005,621.92	536536	5,621.92	At Maturity	3086
24-Sep-18	500,000.00	2.70%	Bankwest	A-1+	27-Apr-18	502,404.11	536551	2,404.11	At Maturity	3088
26-Sep-18	1,000,000.00	2.70%	Bankwest	A-1+	23-Apr-18	1,005,104.11	536544	5,104.11	At Maturity	3087
26-Sep-18	500,000.00	2.70%	Bankwest	A-1+	27-Apr-18	502,404.11	536552	2,404.11	At Maturity	3089
2-Oct-18	1,500,000.00	2.75%	Suncorp Bank	A-1	30-Apr-18	1,507,006.85	536557	7,006.85	At Maturity	3090
3-0ct-18	1,500,000.00	2.66%	National Australia Bank	A-1+	2-May-18	1,506,558.90	536569	6,558.90	At Maturity	3091
8-Oct-18	1,000,000.00	2.70%	Bankwest	A-1+	2-May-18	1,004,438.36	536570	4,438.36	At Maturity	3092
8-Oct-18	500,000.00	2.70%	Commonwealth Bank of Australia	A-1+	8-May-18	501,997.26	536626	1,997.26	At Maturity	3093
10-0ct-18	1,000,000.00	2.67%	Bank of Queensland	A-2	9-May-18	1,003,876.99	536627	3,876.99	At Maturity	3094
15-0ct-18	500,000.00	2.67%	Bank of Queensland	A-2	14-May-18	501,755.62	536632	1,755.62	At Maturity	3096
15-0ct-18	1,000,000.00	2.67%	Bank of Queensland	A-2	16-May-18	1,003,364.93	536639	3,364.93	At Maturity	3097
17-0ct-18	1,500,000.00	2.67%	Bank of Queensland	A-2	21-May-18	1,504,498.77	536649	4,498.77	At Maturity	3098
22-0ct-18	1,000,000.00	2.64%	National Australia Bank	A-1+	23-May-18	1,002,820.82	536656	2,820.82	At Maturity	3099
22-0ct-18	500,000.00	2.65%	National Australia Bank	A-1+	4-Jun-18	500,980.14	536696	980.14	At Maturity	3105
24-0ct-18	1,500,000.00	2.54%	Commonwealth Bank of Australia	A-1+	26-Feb-18	1,513,047.95	536310	13,047.95	At Maturity	3071
24-0ct-18	1,000,000.00	2.65%	AMP Bank	A-1	25-May-18	1,002,686.30	536663	2,686.30	At Maturity	3100
29-0ct-18	1,500,000.00	2.72%	Rural Bank	A-2	28-May-18	1,503,800.55	536664	3,800.55	At Maturity	3101
1-Nov-18	2,500,000.00	5.00%	Bank of Queensland	A-2	4-Nov-13	2,581,164.38	535476	81,164.38	Annually	2653
5-Nov-18	1,500,000.00	2.76%	Rural Bank	A-2	30-May-18	1,503,629.59	536670	3,629.59	At Maturity	3102
7-Nov-18	1,000,000.00	2.80%	Rural Bank	A-2	10-May-18	1,003,989.04	536628	3,989.04	At Maturity	3094

Investment Holdings Report - June 2018

Camden Council

Attachment 1

Maturity Date	Amount (\$)	Rate	Institution	Credit Rating	Purchase Date	Amount plus Accrued Int (\$)	Deal No.	Accrued Interest (\$)	Coupon Frequency	Reference
12-Nov-18	1,000,000.00	2.73%	Bank of Queensland	A-2	1-Jun-18	1,002,243.84	536689	2,243.84	At Maturity	3104
12-Nov-18	500,000.00	2.75%	Rural Bank	A-2	5-Jun-18	500,979.45	536705	979.45	At Maturity	3106
14-Nov-18	1,000,000.00	2.60%	Bank of Queensland	A-2	16-Feb-18	1,009,616.44	536241	9,616.44	At Maturity	3068
19-Nov-18	500,000.00	2.75%	Rural Bank	A-2	5-Jun-18	500,979.45	536706	979.45	At Maturity	3107
21-Nov-18	1,000,000.00	2.60%	Bank of Queensland	A-2	22-Feb-18	1,009,189.04	536261	9,189.04	At Maturity	3070
22-Nov-18	1,000,000.00	5.10%	Bank of Queensland	A-2	25-Nov-13	1,030,180.82	535477	30,180.82	Annually	2661
26-Nov-18	1,500,000.00	2.75%	National Australia Bank	A-1+	12-Jun-18	1,502,147.26	536740	2,147.26	At Maturity	3108
28-Nov-18	1,500,000.00	2.80%	Suncorp Bank	A-1	13-Jun-18	1,502,071.23	536743	2,071.23	At Maturity	3109
3-Dec-18	1,000,000.00	2.80%	Suncorp Bank	A-1	18-Jun-18	1,000,997.26	536754	997.26	At Maturity	3110
5-Dec-18	1,000,000.00	2.80%	National Australia Bank	A-1+	25-Jun-18	1,000,460.27	536785	460.27	At Maturity	3113
10-Dec-18	2,000,000.00	2.80%	National Australia Bank	A-1+	27-Jun-18	2,000,613.70	536801	613.70	At Maturity	3114
12-Dec-18	1,500,000.00	2.60%	Bank of Queensland	A-2	13-Dec-17	1,521,369.86	536086	21,369.86	At Maturity	3047
20-Dec-18	1,000,000.00	2.60%	Commonwealth Bank of Australia	A-1+	28-Feb-18	1,008,761.64	536317	8,761.64	At Maturity	3073
2-Jan-19	2,000,000.00	2.62%	Commonwealth Bank of Australia	A-1+	3-Jan-18	2,025,697.53	536117	25,697.53	At Maturity	3053
2-Jan-19	1,000,000.00	2.60%	Commonwealth Bank of Australia	A-1+	7-Mar-18	1,008,263.01	536366	8,263.01	At Maturity	3076
9-Jan-19	1,500,000.00	2.65%	Rural Bank	A-2	9-Jan-18	1,518,840.41	536128	18,840.41	At Maturity	3055
21-Jan-19	2,000,000.00	2.85%	AMP Bank	A-1	21-Jun-18	2,001,561.64	536764	1,561.64	At Maturity	3111
23-Jan-19	1,000,000.00	2.85%	AMP Bank	A-1	25-Jun-18	1,000,468.49	536784	468.49	At Maturity	3112
30-Jan-19	1,000,000.00	2.60%	Commonwealth Bank of Australia	A-1+	5-Mar-18	1,008,405.48	536346	8,405.48	At Maturity	3075
28-Feb-19	1,000,000.00	5.00%	RaboDirect	A-1*	28-Feb-14	1,016,849.32	535516	16,849.32	Annually	2702
6-Mar-19	1,200,000.00	5.00%	RaboDirect	A-1*	3-Mar-14	1,219,397.26	535517	19,397.26	Annually	2703
15-May-19	1,500,000.00	4.55%	Westpac Group	A-1+	15-May-14	1,508,788.36	535497	8,788.36	Annually	2717
22-May-19	1,500,000.00	4.55%	Westpac Group	A-1+	21-May-14	1,507,666.44	535536	7,666.44	Annually	2718
25-Nov-19	1,000,000.00	2.90%	ING Bank (Australia)	A-*	23-Nov-17	1,017,479.45	535985	17,479.45	Annually	3032
27-Nov-19	1,000,000.00	4.10%	RaboDirect	A+*	27-Nov-14	1,024,263.01	535518	24,263.01	Annually	2760
27-Nov-19	2,000,000.00	2.88%	Rural Bank	BBB+	23-Nov-17	2,034,717.81	535987	34,717.81	Annually	3033

Attachment 1

ORD03

Attachments for the Ordinary Council Meeting held on 24 July 2018 - Page 61

ORD03

120	

Investment Holdings Report - June 2018

Camden Council

Attachment 1

		1,168,642.30		114,868,642.30					113,700,000.00	
2971	Annually	5,326.03	535487	1,005,326.03	8-May-17	BBB+	Bank of Queensland	3.60%	1,000,000.00	4-May-22
2960	Annually	5,205.48	535485	505,205.48	23-Mar-17	BBB+	Bank of Queensland	3.80%	500,000.00	23-Mar-22
2956	Quarterly	1,879.18	535546	1,001,879.18	9-Mar-17	-A	Westpac Group	3.61%	1,000,000.00	9-Mar-22
2954	Quarterly	2,663.01	535545	1,002,663.01	3-Mar-17	-A	Westpac Group	3.60%	1,000,000.00	3-Mar-22
2952	Quarterly	2,942.47	535543	1,002,942.47	1-Mar-17	Ą	Westpac Group	3.58%	1,000,000.00	1-Mar-22
2950	Quarterly	3,306.85	535542	1,003,306.85	28-Feb-17	Ā	Westpac Group	3.55%	1,000,000.00	28-Feb-22
2946	Annually	12,739.73	535483	1,012,739.73	27-Feb-17	BBB+	Bank of Queensland	3.75%	1,000,000.00	28-Feb-22
2940	Quarterly	7,978.08	535541	2,007,978.08	22-Feb-17	-W	Westpac Group	3.64%	2,000,000.00	22-Feb-22
2939	Annually	20,958.90	535547	1,520,958.90	15-Feb-17	BBB+	Bank of Queensland	3.75%	1,500,000.00	15-Feb-22
2938	Quarterly	5,071.78	535540	1,005,071.78	10-Feb-17	-A	Westpac Group	3.56%	1,000,000.00	10-Feb-22
2937	Quarterly	8,802.74	535539	1,508,802.74	2-Feb-17	-W	Westpac Group	3.57%	1,500,000.00	2-Feb-22
2936	Quarterly	6,016.44	535538	1,006,016.44	1-Feb-17	-W	Westpac Group	3.60%	1,000,000.00	1-Feb-22
2975	Quarterly	3,906.85	535544	1,003,906.85	16-May-17	-W-	Westpac Group	3.10%	1,000,000.00	17-May-21
2963	Annually	8,534.25	535486	1,008,534.25	3-Apr-17	BBB+	Bank of Queensland	3.50%	1,000,000.00	7-Apr-21
2958	Annually	10,652.05	535484	1,010,652.05	15-Mar-17	BBB+	Bank of Queensland	3.60%	1,000,000.00	15-Mar-21
3065	Annually	11,361.64	536215	1,011,361.64	8-Feb-18	A-*	ING Bank (Australia)	2.90%	1,000,000.00	10-Feb-20
2772	Annually	15,920.55	535537	1,015,920.55	2-Feb-15	-W-	Westpac Group	3.90%	1,000,000.00	2-Feb-20
2767	At Maturity	136,068.49	535503	1,136,068.49	19-Dec-14	A	Macquarie Bank	3.85%	1,000,000.00	19-Dec-19
2766	Annually	32,054.79	535504	1,532,054.79	16-Dec-14	-W-	National Australia Bank	4.00%	1,500,000.00	11-Dec-19
2762	Annually	37,551.37	535488	1,537,551.37	28-Nov-14	BBB+	Bendigo and Adelaide Bank	4.25%	1,500,000.00	4-Dec-19
3037	Annually	24,655.89	536020	1,524,655.89	1-Dec-17	BBB+	Rural Bank	2.83%	1,500,000.00	2-Dec-19
3035	Annually	25,742.47	535996	1,525,742.47	27-Nov-17	A-*	ING Bank (Australia)	2.90%	1,500,000.00	2-Dec-19
Reference	Coupon Frequency	Accrued Interest (\$)	Deal No.	Amount plus Accrued Int (\$)	Purchase Date	Credit Rating	Institution	Rate	Amount (\$)	Maturity Date
									osits	Term Deposits

Page 8 of 8.